Source Document Log Source Document Discrepancy Log

Drain: BEALS & Cax

				ALL BURGER DEFENSE	If Applicable
	Document	Document	Info From	Document w/	Description of
Main/Arm Name	Name	ID	Document	Discrepancy	Discrepancy
Mayel	DEMIN CONST. DECON	DR.4 Rg 3			
· · · · · · · · · · · · · · · · · · ·	Souverin's LEP.	9-18-1980			
	11	10-10-1980			
	BOND	6-10-1980	<u> </u>		
	USOA - SCS PACKET				· · · · · · · · · · · · · · · · · · ·
	SURVEYOR'S REPORT				
	18	9-15-1999	·····		
	COFCIC	2-9-2000			
	BOND	LF01-08625			
	ASBUILTS	97-9-364	·····		
	-				
					· · · · · · · · · · · · · · · · · · ·
· . · · · · · · · · · · · · · · · · · ·	· · · · · · · · · · · · · · · · · · ·				
······································			- 		
<u> </u>		····		+	
					····
*			······································		

Drain:	BEALS : CON #112
Improvement:	
Operator:	J. LIVINGSTON
Date:	10-14-03

GIS Drain Input Checklist

- Digitize & Attribute Tile Drains
- Digitize & Attribute Storm Drains
- Digitize & Attribute SSD
- Digitize & Attribute Open Ditch
- Sum drain lengths & Validate
- Enter Improvements into Posse
- Enter Drain Age into Posse
- Sum drain length for Watershed in Posse
- Stamp Plans
- Pull Source Documents for Scanning

0-14-03

<u>10-15</u>

Qc'd Summary 11-21-2003 - Slu ok L

<u>Gasb 34 Footages for Historical Cost</u> <u>Drain Length Log</u>

Drain-Improvement: Bases é Cor

Drain Type:	0	Length	Length	Length		
Diam Type.	Size:	(De 4 R. 3)	(DB Query)	Reconcile	Price:	Cost:
THE	10"	800'	800'		3.=/H	\$ 2400.==
	12"	450'	450'			\$ 1800.00
	14*	480'	480'		4.25/IF	J 2040 -=
	15"	890'	870'		5:=/if	# 4458.00
Toral		2620'				10690:
	,					
Open		3358'	3358'		19. 5 7/14	45492.50
······································		1020'	1020'			
	Sum:	6990'	6990'		ß	He 182.00
inal Report:				,		
omments:	<u> </u>					

ORIGINAL SPECIF Width at Top Depth of Cut Width at DR4 PG3 Location Beginning es a paint 150 Jud Month and 100 feet west of the Swith East Comer of Scotion 15, Januship 19 Month Range 4 East and run thence S, 0° 302 600, Just, Thence S. 10° 30'. 8. 300 feet, Thence S. 8° 30' & 350 Lut, Thence S. 43'4: E, 250 Jul, Thence S. 39° 45' & 300 feet, Thence 11 87° 15' E. 600 feet, theme S. 86° 30' & 350 feet, thence S. 61° 30' & 250 fuet, Thence S. 72° 30' & 1350 Jul, thence S, 81° &, 350 Jul, thence Marto & 100 Jul, Thence S, 65° E 200 feet, thence n 75° E. 300 feet, thence S. 5°° E. 100 feet, thence S. 82° E. 400 fuet, Thence 3, 30° & 340 fuet, thence 5, 5° &, 85 feet, thence 5, 15° E, 125 feel, Thence 5, 55° E. 100 feet, thence N. 70° E. 150 feet, where proposed chain temmates in a hatmat watter cause 10 rods Santh and 35 rods West of the Sauth East Comer of the Worth East quarter of Sel, 20 Sel 19, N.R. 4 East Requirements Mano ditch to consist of one row of 10 mole chain the form, sta of stay 8 and one now of 12 meh chain the fam Sta, 8 h Sta, 12+50 and one now of 14 moh diam tile from Sta, 12+50 to Sta 17+30 and are now of 15 meh chain tile fim stay 17+30 to station 36+30 and are now of 15 meh Server tile from Station 36+30 to sta, 36+40 and an lepen chain 12 mohes wide in the batten with side slapes of 45° from Station 36+40 h Sta, 68 On terminus, then E. H. Beals Elect at his love Expire from sta 31740 to stat 7 42 400 Connection of baterats at station Hamed below the contractor will be required to furnish chan The of the sizes and quantities numbered and canned to the Main heiter the taterals already in oplace, We Station 19+10 -- 12 Jut 10 meh chain tole 23+60 -- 25- 11 4 ι/



TO: Hamilton County Drainage Board RE:

RE: Beals and Cox Drain


On September 8, 1980 I made an inspection of the reconstruction done by Taylor Excavating on the Beals and Cox Drain.

At this time I found the drain to be finished except for spot re-seeding bare areas of the bank.

The pipe **e**xtension on the North bank on the Higgenbethom property has not been put in. An agreement was made that Taylor would provide the pipe and the property owner would put it in so her garden would not be destroyed. A follow-up will be made to make sure this is done Also Mr. Loew asked that three (3) tile extensions not be p;aced on the North bank so that the fence would not be cut. The property owners to the North which these tiles serve have agreed with Mr. Lowe.

Taylor has turned in two (2) claims for work which is completed. The claim in the amount of \$9384.00 covers 85% of the contract price. The other for \$1977.50 covers the extra work which was done.

Both claims should be approved by the Board.



Noblesville, Ind. 46060_November 10, 1980_

To: Hamilton County Drainage Board

Re: Beals & Cox Drain

Attached is a claim to Taylor Excavating in the amount of \$1656.00 which represents the 15% retainer on the Beals & Cox Drain Reconstruction.

Upon payment of this claim, which should be approved, the total spent on the project will come to \$13,017.15. Although the total is over the contract price of \$11,040.00 it still falls short of the \$15,528.00 estimate. The overrun was caused by additional clearing, hauling of spoil and extra outlet pipe.

C. Wand

Kenton C Ward.

KCW/jg

- <section-header><section-header><section-header><section-header><section-header><section-header><form>

Form 9

6-67

American States Insurance Company INDIANAPOLIS, INDIANA

KNOW ALL MEN BY THESE PRESENTS, that American States Insurance Company, a Corporation duly organized and existing under the laws of the State of Indiana, and having its principal office in the City of Indianapolis, Indiana, hath made, constituted

and appointed, and does by these presents make, constitute and appoint

----- LUTHER E. POYNTER, GARY MAX POYNTER AND ALBERT POYNTER ------

(Jointly or Severally)

Danville

Indiana ... and State of

of ___ its true and lawful Attorney(s)-in-Fact, with full power and authority hereby conferred in its name, place and stead, to execute, acknowledge and deliver any and all bonds, recognizances, contracts of indemnity and other conditional or obligatory undertakings,

provided, however, that the penal sum of any one such instrument executed hereunder

shall not exceed ONE HUNDRED THOUSAND AND NO/100 (\$100,000.00) DOLLARS ------

and to bind the Corporation thereby as fully and to the same extent as if such bonds were signed by the President, sealed with the common seal of the Corporation and duly attested by its Secretary, hereby ratifying and confirming all that the said Attorney(s)-in-Fact may do in the premises. This Power of Attorney is executed and may be revoked pursuant to and by authority granted by Section 7.07 of the By-Laws of the American States Insurance Company, which reads as follows:

"The Chairman of the Board, the President or any Vice-President shall have power, by and with the concurrence with the Secretary or any Assistant Secretary of the Corporation, to appoint Resident Vice-Presidents, Resident Assistant Secretaries and Attorneys-in-Fact as the business of the Corporation may require or to authorize any one of such persons to execute, on behalf of the Corporation, any bonds, recognizances, stipulations and undertakings, whether by way of surety or otherwise"

IN WITNESS WHEREOF, American States Insurance Company has caused these presents to be signed by its Vice-President,

attested by its Assistant Secretary and its corporate seal to be hereto affixed this ______ day of ______ December

A. D. 19 78

AMERICAN STATES INSURANCE COMPANY

A. D., 19 78, before me personally came

Second Vice-President

, to me known, who

By William M. Evans

(SEAL)

ATTEST: Thomas M. Ober Assistant Secretary

STATE OF INDIANA SS: COUNTY OF MARION

On this <u>5th</u> day of <u>December</u>

William M. Evans

being by me duly sworn, acknowledged the execution of the above instrument and did depose and say; that he is Vice-President of American States Insurance Company; that he knows the seal of said Corporation; that the seal affixed to the said instrument is such corporate seal; that it was so affixed by order of the Board of Directors of said Corporation; and that he signed his name

thereto by like order. And said William M. Evans further said that he is acquainted with Thomas M. Ober and knows him to be the Assistant Secretary of said Corporation; and that he executed the above instrument.

January 10, 1981 My Commission Expires

Linda J. Cannon Notary Public

STATE OF INDIANA } COUNTY OF MARION } SS:

, the Assistant Secretary of AMERICAN STATES INSURANCE COMPANY, Thomas M. Ober 1. ...

I. INOMAS M. UDET , the Assistant Secretary of AMERICAN STATES INSURANCE COMPANY, do hereby certify that the above and foregoing is a true and correct copy of a Power of Attorney, executed by said AMERICAN STATES INSURANCE COMPANY, which is still in full force and effect. This Certificate may be signed and sealed by facsimile under and by the authority of the following resolution of the Board of Directors of American States Insurance Company at a meeting duly called and held on the 15th day of December 1972. "RESOLVED: That the use of a printed facsimile of the corporate seal of the company and of the signature of an Assistant Secretary on any certification of the correctness of a copy of an instrument executed by the President or a Vice-President pursuant to Section 7.07 of the By-Laws appointing and authorizing an Attorney-in-Fact to sign in the name and on behalf of the company surety bonds, underwriting undertakings or other instruments described in said Section 7.07, with like effect as if such seal and wathorized and approved."

In witness whereof, I have hereunto set my hand and affixed the seal of said Corporation, this _____

un ____, A. D., 19 8 0 day of

day of A. D., 19.0. O. TakAyopy printed from the Digital Archive of the Hamilton County Surveyor's Office; One Hamilton Co. Asglatant Secretary Noblesville, In 46060 Form 9-1459 (12-72)

IN-CONS-8

(Rev. 6-73)

Soil Water and Related Resource Data and Guidelines

Prepared for:

<u>Hamilton County Drainage</u> Board Beals + Cox <u>Re: Bliss Johnson D</u>rain <u>C/O: Kent Ward, County</u> Surveyor

Ten Aller Aller Aller

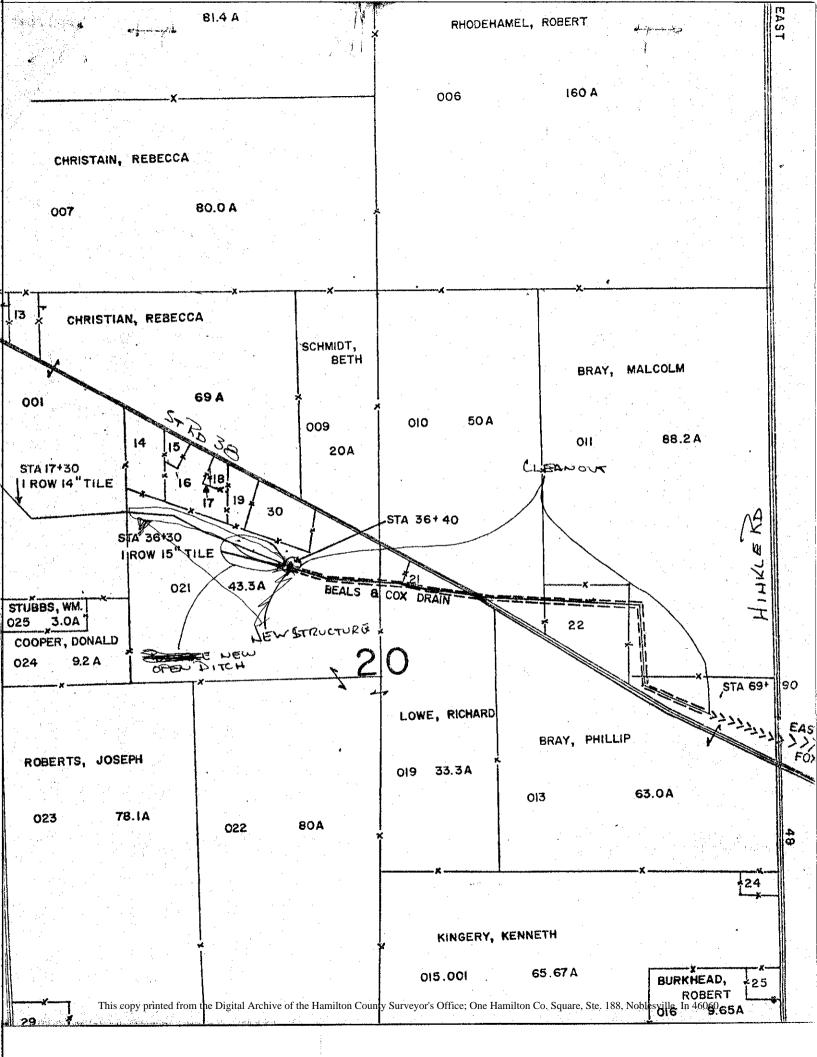
<u>Hamilton County</u> Soil and Water Conservation District

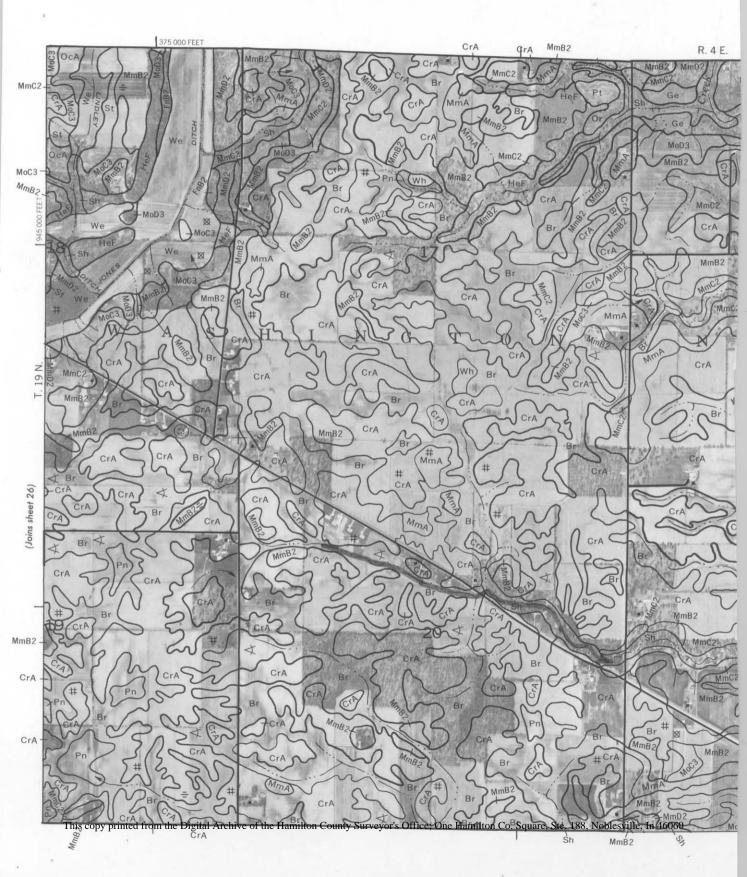
Assisted by:

Tom Schellenberger D.C.

John South SWCD Engr.

United States Department of Agriculture Soil Conservation Service





Request for Engineering Assistance

Request for:	Date: 8-21-19
a. Job investigation and report b. Survey, design, and cost-estimate c. Construction plans and conservation plans	
Name of Legal Drain: BEALS & Cox	
Location: County(s) HAMILTON Civil Township(s)	Washing
Section(s) 20 Township(s) 19	
Aerial photo No.(s) EP-ILL-79	
Are others involved	
gas, telephone, electric, highway, citi	les etc
Narrative Description of Project: DITCH NEROS DRE	DGED & CLEMERD
Approximate quantities: 2700	· · · · · · · · · · · · · · · · · · ·
Approximate quantities: <u>3700</u> open ditch,tile	,
Approximate date information much	
Approximate date information needed:	
Signed	
Signed	nage Board
Signed Kenton C. Wan Co. Surveyor and/or Drain	and the second
Signed	and the second
Signed Kenton C. Wan Co. Surveyor and/or Drain	and the second
Signed Kenton C. Wan Co. Surveyor and/or Drain	and the second

UNITED STATES DEPARTMENT OF AGRICULTURE

SOIL CONSERVATION SERVICE

925 Division St.

P. 0. Box 279

Noblesville IN 46060

February 26, 1980

г

Hamilton County Drainage Board c/o Hamilton County Surveyor Hamilton County Court House Noblesville IN 46060

L

Gentlemen:

Regarding the Beals and Cox Legal Drain

General

Kent Ward, the County Surveyor, requested information; a preliminary report, survey, design, cost estimate and construction check. The preliminary report has already been presented to Mr. Ward verbally. This report contains the survey, design construction plans and cost estimate for the re-construction of the Beals and Cox Legal Drain.

The general location of this ditch is Washington Township, section 20. The ditch approximately parallels State Road 38 between Grass Branch Road and Hinkle Road.

Problem

The most critical problem to be corrected is the lack of a good outlet for the legal drain tile. Farmers have reported many blow holes far removed from the outlet. For several hundred feet before the outlet; water from the tile either bubbles up and flows over the ground or flows through the broken tile. The open channel downstream from the tile outlet winds about and varies in cross-sectional area. Erosion occurs where the channel turns abruptly and flooding can occur if the cross-sectional area is not large enough. Also there is at least one place along the ditch where surface water breaking over the bank has caused an erosion problem.

Soils Information

Brookston - level, deep, very poorly drained, moderally permeabable. Shoals - level, deep, somewhat poorly drained subject to flooding from ditch, seasonal high water table.

Recommendations

The tile should be removed and replaced with an open ditch from the old headwall to where the tile is in good condition. Replacing the tile is not economically sound in this case. A structure will be installed at the head of the ditch to control the surface water and protect the tile outlet. The outlet will be further protected with a 20' foot section of CMP and animal guard. The open ditch from the outlet to State Road 38 will be completely reconstructed. All tile outlets into the ditch will be protected with a CMP and animal guard. From State Road 38 downstream the channel should receive attention only where problems occur. Corrections include straightening and protecting curves, removing log jams and silt bars.

Tom Schellenberger District Conservationist (SCS

Yohn South SWCD Engineer

TS/JS/jmo

SPECIAL INSTRUCTIONS

-Construction-Notes-for-Beals and Cox_Legal_Drain_

- 1. Reconstruct channel from new headwall (0+00) to station 31+00. Dimensions: 2:1 side slopes 4[#] bottom width 0.36 % grade
- 2. Rockchute is to be placed @ station 0+00. The location will be marked and if there is any doubt the contractor is to contact the surveyor or John South, SWCD Engineer.
- 3. The old head wall at station 20+100 is to be removed and buried.
- 4. Riprap the bend on the east side at station 27+00 just south of State Road 38.
- ⁷5. Recut the channel from 28+00 to eliminate the sharp bend. The cut should be less than four feet: The existing channel will be filled.
- 6. Protect corner at station 32+00, east bank.
- 7. Straighten the horse shoe bend at station 30+50 with a new channel. The new channel must have the same cross-sectional area as the present channel. Fill in the old channel. Fill in the old channel. Fill in the old channel. Fill is to be placed.
- 8. Straighten and raprap the bend at station 40+00.
- 9. From station 44+00 to 45+50 the sharp bends are to be replaced with one gentle curve. Riprap may be needed to protect the west or south bank.
- 10. A corrugated metal pipe with animal guard will be placed over all exposed tiles.
- Special caution and care must be taken when working on Malcomb Bray's property.
- 12. Use seven inch graded riprap where riprap is called for.

13 Trees are to be removed that are on the slope or provent con-

14. There are several tile holes that need to be repaired in the regal drain. These blow boles are from grassy Branch Road to the new headwall site. The file is a 15" at the outlet

IT. AT APPROXIMATELY STA 16 +00 A CROSSING 15TO 13 PLACED ACROSS THE DITCH, EITHER A ROCK CHUTE OR A PIPE CROSSING WILL BE USED. BEBID AS ALT. A &B. THESE ARE TO

- 15. The digging is to be done on: the south side from 0+00 to 20+50 (where fence begins) the northside from 20+50 to the end.
- 16. Seeding will occur at the end of each day during construction. It is very important to seed while the ground is still moist.

Seeding rates:	30#/acre of fescue
	10#/acre of rye grass
	600#/acre 2- 2-12 fertilizer
	2 bales of straw/structure site

- 17. Bench marks:
 - TBM#1 Nail in south side of corner post -100" North of station 1+00 El. - 100.0
 - TBM#2 Nail in south side of head post, 30[#] north of ditch at station 11+25 El. 93.0
 - TBM#3 Nail in south side at corner post, 30^M south at ditch at station 20+75 El. 90.48
 - TBM#4 Orange dot on the south west corner of the south wali, State Road 38 bridge El. 89.11
 - TBM#5 Nail in tree 50^{*} west of station 33+00 El. 89.23
 - TBM#6 Nail in north side of corner post 75[#] south of ditch at station 39+50 El. 83.22
 - TBM#7 Nail in tree station 46+00 E1. 80.01

6. Digging new channel to eliminate horse shoe bends 300' @ \$4,00/14 \$ 1200 Clearing - 14 ac @ \$1200/ac 2 \$ 300 if Malcomb Bray does his clearing 8 Seeding 45 RC @ 300/ac \$ 1350 6 bales of straw for structure @ \$4/bale \$ 24 9. Repair fince - unknown cost Sub-total \$ 14,117 Tothe Contingencies 1411 Total 15528 This copy printed from the Digital Archive of the Hamilton County Surveyor's Office; One Hamilton Co. Square,

CKINTO X-ING ON LOWE PROPERTY Cost Estimate 1. Repair 30' of 15" file Material 30' @ \$2.80/4 \$84-Labor - 6 krs @ 40/hc 1240 Rock chote headwall 2 "" Graded Riprap 92 Ton @ 12/Ton \$1104 Bedding 315th @ \$10/ton \$ 360 20' of 18" HCMP @ *11/Et \$ 220 18" Animal Guard \$ 35 Installation \$ 500 3 Excavation 0+00-10+00 3.5' new channel 3.00/4 \$3000 16+00-19+00 1.5' cut @ \$2.50/ft \$ 2250 19+00-33+00 10' cut @ \$1.75/Ft \$2450 4. HCMP - thought to be needed but not positive 2-8" CMP 2- 6" CHP 5. Riprap protection for four bends 10th /bad 40 ton of 7" Graded Riprap @"12/Ton \$ 480 Labor - Shrs @ +65/hr \$ 520 This copy printed from the Digital Archive of the Hamilton County Surveyor's Office; One Hamilton Co. Square, Ste. 188, Noblesville, in

Estimate t2000 Cost

Colverts 2 - 4' Culverts needed Cost Estimate 60' of 4' Pipe^{35/AI, \$7800} stone + Installation 1200 of pipes 3300

BID FORM

TO THE HAMILTON COUNTY DRAINAGE BOARD

The following Bid is for the Maintenance of the _____ Drain.

BASE BID

TOTAL BID PRICE

TABLE OF CONTENTS

PAGE NUMBER

INS TRUCTIONS TO BIDDERS	1-9
SPECIFICATIONS	9 - 20
SPECIAL INSTRUCTIONS	
BID FORM	BF 1- 3
CONTRACT	C-1

SUPPLEMENTARY BID

),	inch	TILE	PER	LINEAL "	FOOT	CONCRETE or CLAY
	inch	11	17	11	11	an 1999 - The Contract of the
	inch	tī	11	11	H	۲۰۰۳ ۲۰۰۳ ۲۰۰۳ ۲۰۰۳ ۲۰۰۳ ۲۰۰۳ ۲۰۰۳ ۲۰۰
8	inch	11	11	11	11	an a
10	inch	11	11	11	11	
12	i.nch	11	11	11	11	
1),	inch	11	11	11	tt	
16	inch	Ħ	11	11	11	
18	inch	11	11	11	11	
20	inch	11	17	11	11	
22	inch	11	U	11	11	
24	inch	It	11	11	Ħ	
27	inch	11	tī	11	17	
30	inch	11	11	11	11	

		CORRUC	JATED	PIPE	PER	LINEAL	FOOT	<u>16GA</u>	14GA	12GA	ANIMAL GUARD
8	inch	t 1	11	11	Ħ				-		
10	inch	11	11	tt	TT.						
12	inch	11	11	tt	tī						
15	inch	It	11	Ħ	11			Side of the local division of the local divi			
18	inch	11	11	11	11						
21	inch	11	11	t I	11						
24	inch	11	ŧ	11	Ħ						
30	inch	11	11	Ħ	n				<u></u>		
36	inch	11	11	11	it			ation of the local data and the			

This copy printed from the Digital Archive of the Hamilton County Surveyor's Office; One Hamilton Co. Square, Ste. 188, Noblesville, In 46060

•

.

SUPPLEMENTARY	BID	(con!	t)
---------------	-----	-------	----

BF-3

CONCRETE PER CUBIC YARD	i -		_		
STONE OR CONCRETE RIPRA	P PER CUBIC YA	RD	_		
DIRT FILL PER CUBIC YAR	מ		_		
GRAVEL FILL PER CUBIC Y	ARD				
MACHINE PRICE PER HOUR	WITH OPERATOR				
CRANE BULLDOZE					
	NITH LOADER		1		
TRUCK	⅓Ton	374	I Ton	2 Ton	Over 1 Ton
LABOR PER HOUR (NOT INC SUPERVISIORS LABORERS	LUDING MACHINE	OPERATORS)			
OTHER BIDS ITEMS					
THE ABOVE BID HAS BEEN S	SUBMITTED THIS_	DAY	OF		_19
BY: Name of Bidder		-			
		By:		der	
		Sign	ed for Bide	der	
This copy printed from the	Digital Archive of the Har	nilton County Survey	or's Office; One Ha	amilton Co. Square, Ste. 18	8, Noblesville, In 46060

CONTRACT

C-1

The Bid of		having been acc	epted, the
Hamilton County Drainage		· · · · · · · · · · · · · · · · · · ·	
the "Board" and		-	
part, herein after called			
Specifications and the sa			
the Reconstruction of the		·	Drain.
The said bid is hereby in	corporated by refer	ence. Witness our ha	nds this
day_of		19	
HAMILTON COUNTY DRAI	NAGE BOARD		•
BY :	Chairman		
	<u>, , , , , , , , , , , , , , , , , , , </u>		
	······································	•	
		•	
	BY:	(Name of the second	party)
			• .
	~ ,		

U.S. Department of Agriculture Soil Conservation Service 29 8-31-Date \$cþ Noblesulle Work Unit Cox Beals Drai + D Name Unit of Govia Group Individual (circle one) preise Str Open Spavey llob Consl. Layout Design Sur. Other Const. Check Field No GPCP No C.I. No. <u></u> Rest REAP No 4 Sec. 团团团 H Ņ Sign X 1''= Legal Description R Т Sec o Location SCS-ENG-28 (1-72)

t starting :

¢. .

¥.

Cale in

 ~ 2

.

					• • • • •					¢ S	soth		- - -	
Şta.	B.S.	Н.1.	F.S. or Grade Rod	Elev. or Planned Elev.		**					hand		Ť	1.
0+00	i De la Diffici	106.05	12.55	93.4		\sim	HUVERY STRE							
	e one other		11,25	94.8			- 775- 15"7417							
í 			8.55	97.5			CONSIDE SNUT	NOR		_]
a sana nga sa sana	· .		9.5	96,5			+15 4/20 1		+-+-					
			8.9	97.1			+25' +40	! 						
·	and and a second a		8.7	97,3			+50' +90	: 						1
A starter and a starter	· · · · · ·	. •	8.2	97.8		:=: .	+40' 130							
1+004		a da a	10.2	95.8										
			3.85	9.7.1	%									
BM™	6.05	 	5.05	100,0			MALL IN COCHER DE	ज्या द	01.5-4	- 28	Lige	TH STA	1100	5
2+0012	· · · ·	106.05	11.10	94.9	· · · ·									
65			9.8	96.2	··									· ·
3+004			11.4	94.6										
65	i. Çave çemere		10,2	95.8										1.1
4+004			12,8	93.2		~`\!								
65			11.2	94.8	: .	2								
5+00q			N.F	93,9										
65			N.S.	94.5	ر. الريد سري	e di								
TP	in j	98.55	9.2	96.85		* ·								
6+002			5,0	93,5										
Us.		· · · · · · · ·	4.5	94.0		۲								
7+000			6.7	91.8	×									: 3.
65			4,4	941										-
	•	· · · · · · · · · · · · · · · · · · ·	G	PO : 1972 O - 45	58-713								••••••••••••••••••••••••••••••••••••••	

	Ne e pe		1	1	1												 				••			3	
Sta.	B.S.	H.I.	F.S. or Grade Rod	Elev. or Planned Elev.																					ļ
8+00	-	1	7.8	90.7									· · · · · ·		<u>.</u>						_			-	
<u> </u>		,	4.8	93.7																_			-		
1.9.00y			8.7	89.8									-					-						L	
65			8:0	92,5				. .			-				}										
TP	54	97.35	10.6	91.95							B	+K	> +		7	+1	P	10´	K	+	zo	┟┈┟╴			ļ.
10+00	2		82	89.1			11	2	ļ.,	4	6	5	L,	5		6	h	49		4.	6			-	
1 +000			8,1	89.2							42.7	192.2	07.8	8	1 00	8		12.4		5	3				
G\$	2		6.0	91.3		4 () * * *	· ↓↓					H	00		-						2		-		-
BM#2			4.35	93.0			AIE	11 9	1674	21-2	<u>>57</u>	0	s 410	> रह र		5 <	a	c.	5	<u>. 1</u> 2	11	42	\$	e L	
12,004			8.5	8 8.8		· · ·		- -							· · ·						<u> </u>		_	-	
65				90.2	in di Mananananan		<u> </u>	+	-								+			_				+	ŀ
13+000			87	88.6		· · ·	++																		ŀ
			64	90.9		-	 -											-+-					_		
14+00		· · · · · · · · · · · · · · · · · · ·	B.9	88.4		· ·								 									, <u> </u>	+	-
65		· · · · · · · · · · · · · · · · · · ·	7.4	89.9			+	.											+-+		·]	ļ			-
15.00			9.6	82.2				+		¢1,,	29		X -		e						-			-	 -
65		· · · · · · · · · · · · · · · · · · ·	7,8	89.5			+-+-	+-+-	·	ΨV)]			ηÞ	Ŷ	22	120						.
TP	512	94.93	7.62	89.73				.	: 		Ż.	-	4	.	[.(d2		0	4	<u>\</u>			_		
16+00		· · · · · · · · · · · · · · · · · · ·	6.9	98.0		-+-	++		·		*		9	↓ ,	,a N	100	+10	0	1-	2	·	┟─┟	-+	-	Ļ
17+00			8.0	86.9			+		+-+		9 <u>0.</u> 7		1.68		88.0		4	0 	1	_		-	+	-	-
			5,4	89,5		··· ··	<u> </u>	4				-									-		-		+
18+00			8.4	86.5			+				i				·								-		-
65		-	6.7	88,2																<u> </u>			<u> </u>		
SCS-ENG-29 (5-70)	l •	-		GPD : 1970 0	385-053				-					•		* .		• •			÷	. •		•	

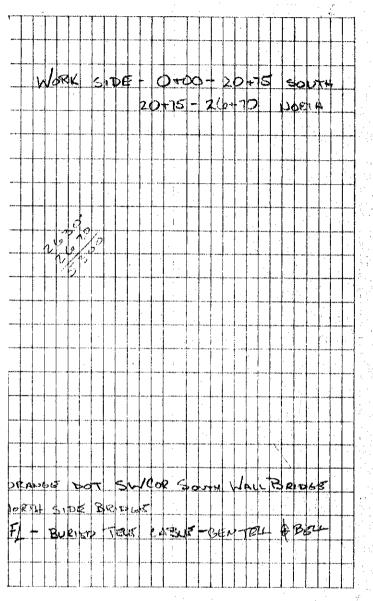
ł.,

		L			1	1		•		•					÷.,							- 4 * - 4	7	ст.,
	Sta.	B.S.	Н.1.	F.S. or Grade Rod	Elev. or Planned Elev.		-																	T
	19+0011			8.80	86.1											7		20		32	120			
	65			10.30	88,6		-										19	10	,	1	630	7		
	+50		·	1				-	ы, c		. 10		1.000		1147									
	20.00			9.70	85,2	1	a lanca	•																
	1			1	87.0	-		, ,									.							
	21+00			10,40	84.5]																		-
	65	· ····································		6.90	88,0		, est			ļ					. 		-				· .			-
CP 4 Coch	TP	3.65	91.78	6.80	88.13	1 	• .			ļ											. -		 	
	BM#3			1.30	90,48			61	<u>. (</u> 1.)	60	~ #	50	> oF	4	ZRS	T :	214	24	2	1s	sam	-570	rG	4
	22+00			7,9	83.9	; 	•			<u>├-</u> ╏	╆╼┾╸	1	- the second sec	 	<u>{</u> }			-F+	<					
						-				43		4	101-	10.2	ינך	a c	1	41	4	0	44	_		_ <u>_</u>
ан Иун	23+00				83.6	· · · · · · · · · · · · · · · · · · ·				101/2	X	824	₩ F				0 7	87.1		87.8	1.13	_		-
	65			4.6	87.2					10		2	.In) 		1		00	1-			+-
	24+00				83.3			-		 	l					- 6	in 5	ta	> t			-	┝╾┯┿┹	
	65	·			87.0	-	$\mathcal{L}^{(n)}_{i}$		17	22	2	= 17	TH	78	A	Ś	πĄ	24	78	2	120	d+	ŧ₽	*
	25 +00		 	1	82,9																	-		
	65	<i>k</i>		1	86.5						+ +	·			ļ						•	+		
in ei Alter Alter		4.5	90.68		86,18		1	-																-
N G	26+00		·····	1	82.4	1			<u>_</u> R;	eno	<u>×.</u>	<u>G</u> Re	<u>_x.</u>				 +-	-			-	┿┥	4	+
	65 26+70			5.0	85.7						ļļ.				+-+			-						+
	20+10	······································			81.9		••	210	1 ¹⁰ 10	a s	7	K	25	0	He	1				17	761			÷
	BM#4				85.2	·.		53	1 Ce	2	PP.			Ma		<u>OR</u>		5 1 1 1 1 1 1 1 1 1 1 1 1 1 1 1 1 1 1 1	-	<u>P</u>	9.a.v.m/*	4		+
	SCS-ENG-29			1.57	89.11 GPO : 1970 0-	-385-053		<u> </u>		<u>.</u>		1	<u> </u>	Ļ	. <u></u>			i		<u>_</u> .				ŀ
1.213	(5-70)															÷ 1							• 1	11


	<u> </u>	1	1		.'
Sta.	8.S.	н.і.	F.S. or Grade Rod	Elev. or Plonned Elev.	
TP	5.9	9438	2.2	88,48	
BM#3		· · ·	5.0	89.38	
TP_	8,15	97,58	4.95	89.43	****
BM#2			5,72	91.80	
TP	leit	Q 7,98	5.70	91,88	
TP_	9 51	10605	15	9648	
BM#1		· .	7,2	98,85	
BM#1		1065	6.5	100	
TP	3.8	100,9	9.4	97.1	
BM ⁷ 2			7.9	93	~~
<u>TP</u>	4.4	95,5	9.8	91,1	
BM#3			5.0	905	•••
TP	3,35	90.45	B.4	87.1	_ ,Å.
<u></u>			1:35	89.10	~
	<u>A</u>	<u>A</u>	<u> </u>		
Y	\sim	\sim			
BMT4	1.65	90,76	-+-6=5	89.11	
27+00			8.7	82,1	-
27+20			8.3	82.5	•
65			5,9	84,9	
28+50			9.5	81.3	•
SCS-ENG-29 (5-70)				GPO : 1970 0385-053	

 46.5^{+6}

19 19 0-



	·			ľ .	_	
Sta.	B.S.	н.і.	F.S. or Grade Rod	Elev. or Planned Elev.		••••
165			7.1	83.7		•
29+00			9.6	81.2	· · · ·	
TP	6.34	92,88	4,22	86.54		
30+00			12.5	80.4	······	
65			9.0	83.9		
31+00			12.3	80.6		
65			9.6	83.3	· • · · · · · · · · · · · · · · · · · ·	
32+00			13.0	79.9	· · · · · · · · · · · · · · · · · · ·	
(5			9.6	83.3		
33100			13,4	79.5	 	
65			8.9	84.0	 	
BM#5			3,65	89.23	-	
BM#5	0,98	89,66	3.65	89.23 88.68		
,	0,98	89.66				
TP	0,98	89,66	4.2	88.68		
TP	0.98 ,14	89,66 89,37	4.2	88.68		
TP BM#4			4.2	88.68 8 9. <i>0</i> 8		1
TP BM#4 BM#5	.14	89.37	A.2 0.53	88.68 89 .08 89.23		Ì
TP BM#4 BM#5 TP	.14	89.37	A.2 0.58 	88.68 89.08 89.23 81.33		
TP BM#4 BM#5 TP	.14	89.37	A.2 0.58 	88.68 89.08 89.23 81.33		Ì
TP BM#4 BM#5 TP 34+00	.14	89.37	A.2 0.58 7.04 5.4	88,68 89,23 89,23 81.33 79,3		1
TP BM#4 BM#5 TP 34+00 35+00	.14	89.37	A.2 0.58 7.04 5.4 5.3 2.0	88,68 89,08 89,23 81.33 79,3 79,4		Ì
TP BM#4 BM#5 TP 34+00 36+00 65	,14 2,42	89.57 84.75	A.2 0.58 7.04 5.4 5.3 2.0	88,68 89.08 89.23 81.33 79.3 79.4 82.7		i



79,3

Slot00

		1	92 (* 1997) 1	1 - 1 - 1 - 1 - 1 - 1 - 1 - 1 - 1 - 1 -		İ												* . .2	•	•		7	
	Sta,	B.S.	H.I.	F.S. or Grade Rod	Elev. or Planned Elev.			TT.						-							Ī		
	36000			ז.5	79.3		~1																
	65			5.0	81,8		1 . m							:									
	37+00			ଞନ୍ଦ	78.3										:								
	65		· .	4.9	81.9		-T 1													·			ļ
	TP	5,25	86.19	5,85	80.94		·													-			ļ
	38+00			84	77.8	·		Fe-2	(P-	Ln	- 15				· .		-				. .		· .
	65-			5.25	81.0		Z - 4		•														-
1849 1919 - 1919 - 191	38+75			കദ	77.9		1	MAS	T 5	2	2120	5.5.1	-0	- (àC.	Mr	n	k	<u>da</u>	<u>e</u> u	- 41	<u>. (</u> 5	·
	38-89			8.5	22.7			EAST	- 51	> (_10_	5. N	_						l.		┟╍┟	<u>.</u>	-
	39 100		· · · · · · · · · · · · · · · · · · ·	9.1	27.1	······································								· • • • • • • • • •							 		
	65	· · · · · · · · · · · · · · · · · · ·		4,3	81.9			_			 	 				. 	_			_	┝	_	
	BM#6	···.	-	2.97	83,72	······································		JAIL	Nr	00	μę	b c	02	105	35	Sc.	л.	, 🤆	T ¢	<u>• B</u>	ÌΤ	SC	4
	40+00			8,5	727			_		· ·							_						
	65			[80.6			STR	40			+ 5		1			i		1 I I				
	41+00		-	9.5	76.7				. O 4	n	AX4	<u>1714</u>	n. \$		44	7+6	P	10	4-1	4 2	₽		-
	;					-				a 1 1	- +1	H		q.		3	П	۹ 	+				-
									E	3	_(b i	18	5	<u> 9.5</u>		q.2	6	2	5	5	+		-
	TP	5,9	88.49		82.59))			<u></u>				26				80-		80,	+		
	42,00				76.4	a da an				0.4			}	-0-		-0		ò		0. 2		┝╌┝	
	<u> </u>				80,5	19 (11 - 11 - 11 - 11 - 11 - 11 - 11 - 1					<u> </u>				+				-		-	┝╧╇╤	+
	43+00			12.8	75,7		14,	<u>toc</u> e	OF	180	<u>vr</u>								-				
	<u> </u>				.79.9						 - -		ļ				-+					ļļ.	
	TP SCS-ENG-29	2.2	84.41	6.28	82:1.	385-053							L.	<u> </u>					Ŀ	LL	Ļ		
÷.	(5-70)															· ·			·. 			· · · ·	

職門に

ų.

1.16	27		19439		10 A		- 24
行りに	lei -	动的人	C1817	10 10 10 10 10 10 10 10	1. A.	7	

5		1			an an an Anna Al Charles	na Sea Chairtean	· . ·		an Antonio				· :				t bila N		ar di Na di		alla Ala				ini aga Talas Mari	
	Sta.	B.S.	H.I.	F.S. or Grade Rod	Elev. or Planned Elev.			7	11	ГТ	TT		Ţ.	TT	11	<u> </u>	1-r	، 	T		t				53	
	· 44+00			8.3	7.6.1		·······				+	-				<u></u> ,										
	65	>		5,2	179.2	<u> </u>							┝╌┟╌	┥┑										-		
	45+00			8.6	75.8					(-)	6	(- u (- n	1.C.M		-R0 -R	~	20	ra.	41	+ +	0	5	24	e	50	_
散点	65			5,6	78.8	· · · · · · · · · · · · · · · · · · ·					╋							-					-	\downarrow		-
	1			5.0	29.4		· · · · · · · · · · · · · · · · · · ·	+							+-+-			-	-						_	-
	46+00			8.8	75.6		••••••••••••••••••••••••••••••••••••••			21-2	. I	1.4.2.	5 1	- '3 C	<u>}</u>	<u>63</u>	5	5	(T. #	v.c	24-1	¥. 17.	PFD.			
	65		New Proto a second a solution of solutions	1 . 1 . 1	79.1			-				\dagger		····					-						_	ľ
	BM#7	3,1	83.11	4.4	80.01		-	114	ю	11	- د	TR	1.93	4	2. 1 M		1		-			╞┼	-	 -	-	
	47402			1	74.4		· · ·	-				-1	350 22			-							-		-	
	48.000	and a second		4.6	78.5		· ·	•										┝╼╍┥╴		+			╺┼┈╎		+	
		• • • • • • • • • • • • • • • • • • •			75.1		• . *																		+	
	49,00				78.6			-																-		1
	TP	14.0	<u> </u>	9,0	74.1					 												·				
		3,2	89.91	7.2	75.91						-				-											
		444	90.21	2.9	61.01				-											-						
6	19 A A A A A A A A A A A A A A A A A A A	4.7	91.23		88.14		· · ·	+																		
	BM##4			1	8653			+-+	-		-									-		-				
												_		+				 		-		-	. 			
					· · · · · · · · · · · · · · · · · · ·	androna da serie da s En la constance da serie da ser		+	+-+		· • • • • •							-				-		44		. * 2
2 				19 ¹ -1999 (19.45)				<u></u> †i[<u>.</u>						-	-		-				-				
						••••••••••••••••••••••••••••••••••••••	<u>_</u>		╋		$\left - \right $	-		┝┤╾	-	•									_	
1. 1. 1			American Constant and American American				· ·		┥╼┠	••• ···				╞╼┥╼╸							; ;	.	· . ·			
SC	S-ENG-29 (5-70)				GPO : 1970 D-38	5-053		Iļ	·	- <u>Li.</u>	└ ╶ ╻┤ ₋	L.		ⅠⅠ	Ľ.,		<u>_</u>		_ _						_	



Hamilton County Soil and Water Conservation District

P. O. Box 279

925 Division Street NOBLESVILLE, INDIANA 46060 Phone: 773-1406

Hamilton County Drainage Board County Court House Noblesville, Indiana 46060

Dear Drainage Board Members,

Pursuant to your request, the attached report was prepared for your consideration concerning the Beals and Cox Legal Drain

The report was prepared in accordance with the provisions as set forth in the joint Memorandum of Understanding between the two governing bodies.

This basic resource information, plans and/or specifications, provided by the District with assistance of the Soll Conservation Service is for the purpose of the Drainage Board in making land treatment decisions as they relate to legal drains. The District is not empowered with this responsibility.

The District will continue to provide assistance to the Drainage Board or its representative on the above mentioned project, upon request to the District.

Respectfully,

Yavin Stuart

Gavin Stuart Chairman District Board of Supervisors

GS/sm

		TTT	TITI						ТТ			TΤ				
ΕN	-														-	_
			5												-	-
E_T_			231					1							-	
		\sim			Ret R										-	
		(38)	\downarrow		*			e Ra							-	
	i i				* thon y			Nin kle							-	-
_								*	ļ						-	
					03 12	\square									· -	
			_ 202			4	A CONTRACT	\sim							-	-
E							1			à.,					-	
					2		/ !		\square	<u> </u>						
E					- Ch		196#								-	
					5 Kss			:			\uparrow	<u>`</u> 38	3)			
E					Cres.							C			-	
- 									-			,		\geq		
															-	
			.1		5 I		יאדוחו	י ום ו		K 1						
–					_: L	Sca	CATIOI	N FL = <u>4060</u> f	eet	IN .					-	
				1.1.1.			LEGE		Li	1111						
Road —	— — — — – oundary — -						I	iew Til		nstalled— eep Ditc				•		
Permane	ent Fence-			×	×	x	— × — I	propose	d l	Deep Dit	ch — — —					
	Tile Line d Tile Lin							ropose	d :	allow Di Sha <u>llow</u>			>			
line	Statio	ne	Drain	Drain				<u>ETA</u>		. <u>S</u> tch di	moneid			Cono	city	
		113	area	curve		-		Dept	h	Тор	Botto	om	Side		Avail.	
			acres		%	ft	./sec.	fee	t	feet	feet	t.		c.f.s.	c.f.s.]
<u> </u>	0 100 - 3	1100	333	B	0.36		3.8	4.0	2		4'		2:1	52	96	
 						<u> </u>										
															<u> </u>	
		\square														
-					ļ											-
	<u> </u>					<u> </u>	<u>.</u>	Ļ	f			<u>ו</u>	ТСН	PLAN	<u> </u>	┥
Quant	ities:_	• •														
		-		.										GRICUI	TIRE	
								0.	S(DIL CO	NSER	VA	TION	SERVI	GE/	
								Designed .	5.	South	D	ate	Approved by	Dea	Parel	
								Drawn						<u> </u>		:
								Checked .	D.	Wall	?/E		Title Dra			
								Reviewed.				- P-	of		IG-33 4,776-1(2	

PROFILE (OPTIONAL)		
	STATIONS	
NTITIES		
TOTAL LENGTH DITCHES CONSTRUCT		
AREA BENEFITTED 333 ACRES		
RTIFY THAT THIS JOB MEETS ALL -	THE REQUIREMENTS OF THE INDIANA	Top_widtht
DARDS AND SPECIFICATIONS FOR DE	THE REQUIREMENTS OF THE INDIANA	
NAGE MAIN OR LATERAL (180) AND	THE DIANG TO DITCH (CODE 590) OR	
	THE TEANS AS DESIGNED.	Total 3.0
KED BY:		Total 3.0 depth
	DATE:	
RKS:		Bottom Bottopes
RKS:	om the Digital Archive of the Hamilton County Surveyor's Office; One Hamilton	Bottom width 4'



Moblesville, Indiana 46060-2230

August 7, 1998

TO: HAMILTON COUNTY DRAINAGE BOARD

Fax (317) 776-9628

RE: Beals and Cox Drain

Attached is a petition and plans for the particle reconstruction of the Beals and Cox Drain filed by Brehon Properties, LLC. The proposed reconstruction will not require the relocation of the existing open ditch. The reconstruction will involve the dredging of the open ditch to a point 800 feet downstream of the tile outlet for the drain. This will be done as shown on the profile, which is attached. This work was required as a condition of development for the proposed landscape nursery on the Brehob site. A bond has been submitted for the performance of this work.

The reconstruction is to be preformed on the Brehob property at the petitioner's expense. Therefore, I believe that the Board may approve the proposed work under IC 36-9-27-27-52.5

 \mathbf{rd} Kent Hamilton County Surveyor

To: ACDR RE! BLALS & Gr DRAIN

ATTACHED IS & PETTERD AND PLANS FOR THE PARTIAL RECONSTRUCTION OF THE PLANS & CONDITION FILLED BY BRECHER PLEATER PLAS LLC. THE PROTOSED RECONSTA RECONDENIE AND RECOURSE THE RELOCATION OF THE EXISTING OPEN DIEH. THE RECONSTRUCTION WILL INVOLVE THE DRESGENED OF THE OFEN DITCH TO P POINT BOD FETS DOWNSPECED OF THE OUTLES FOR THE DRAIN. THIS WILL BE LOONE AS SHOWN ON THE PROFILE WHICH IS ATTACHED. THIS WORK WAS RECOVERED AS A CONDITION OF DESILOPMENT FOR THE PROFOSES LANDSCREE NURSPECT ON THE PIECE HOR SITE. A DOWN

THE RECONSTRUCTION IS TO GO PREPARENCES ON THE BREADE PROPERTY AT THE PETITIONERS EXPLASE. THEREFORE, I BELIEVE THAT THE BOARD MAY APPENDE THE PROPOSES WORK UNDER 1036-9-27-52,5



Kenton C. Ward, Surveyor Phone (317) 776-8495 Tax (317) 776-9628

Suite 146 One Ilamilton County Square Noblesville, Indiana 46060-2230

M.L. Anderson Construction Inc. 1620 Smith Valley Road Greenwood, IN 46142

September 15, 1999

Re: Final Inspection - Beals & Cox Regulated Drain Brehob Nursery, 4867 Sheridan Road

On September 9, 1999 the Hamilton County Surveyor's Office made a final inspection of the improvements to the Beals and Cox Regulated Drain on the Brehob property located at 4867 Sheridan Road. All items addressed on June 24, 1999 during my on site meeting with Ken Bush of M.L. Anderson Construction have been completed satisfactorily.

VEYOR'S

OR

This office will need to receive record drawings (as-built drawings) for the reconstruction prior to the release of sureties.

Please feel free to contact me at 776-8495 if I may be of further assistance to you.

Sincerely,

Andrew D. Conover

CC: Brehob Nursery Banning Engineering

CERTIFICATE OF COMPLETION AND COMPLIANCE

FEB 1 7 2000 UFFICE OF HAMILTON COUNTY SURVEYOR

To: Hamilton County Surveyor

RE: RECONSTRUCTION OF BEALS & COXDRAIN-BREHOB NURSERY

I hereby certify that:

- 1. I am a Registered Land Surveyor or Engineer in the State of Indiana .
- 2. I am familiar with the plans and specifications for the above referenced subdivision .
- 3. I have personally observed and supervised the completion of the drainage facilities for the above referenced subdivision .
- 4. The drainage facilities within the above referenced subdivision to the best of my knowledge, information and belief have been installed and completed in comformity with all plans and specifications.

_____ Date: _2/9/ theil A Signature: JEFFREY A. BANNING Type or Print Name: Business Address: ____698 TOWER ROAD, SUITE 100 PLANFIELD, IN 46168 Telephone Number: 317-839-258(

SEAL



INDIANA REGISTRATION NUMBER

19300091

INTERCARGO INSURANCE COMPANY 1450 E American Lane, 20th Floor Schaumburg, IL 60173-5458



PERMIT PERFORMANCE BOND

Bond No. LF01-08625 Prin	cipal Amount _ <u>\$5,000,00</u>
KNOW ALL MEN BY THESE PRESENTS, that we _	Brehob Properties, LLC
as Principal and <u>Intercargo Insurance Company</u>	· · · · · · · · · · · · · · · · · · ·
an <u>Illinois</u> Corporation, as Sur	ety, are held and firmly bound unto
Hamilton County Board of C	Commissioners
in the penal sum of <u>Five Thouand and 00/100</u>	(Dollars)
(\$ <u>5,000.00</u>), lawful money of the United States	s of America, for the payment of which well
and truly to be made, we bind ourselves, our heirs, exec	utors, administrators, successors and
assigns, jointly and severally, firmly by these presents.	
WHEREAS, <u>Brehob Properties, LLC</u>	
has received a permit to construct at <u>4867 Sheridan F</u>	Road, Noblesville, IN

in _____ Hamilton County, IN _____ the following improvements:

Reconstruction of Beals and Cox Drain

NOW, THEREFORE, THE CONDITION OF THIS OBLIGATION IS SUCH, that if the said Principal shall construct, or have constructed, the improvements herein described, and shall save the Obligee harmless from any loss, cost or damage by reason of its failure to complete said work, then this obligation shall be null and void, otherwise to remain in full force and effect, and the Surety, upon receipt of a resolution of the Hamilton County Commissioners Board indicating that the improvements have not been installed or completed, will complete the improvements or pay to the Municipality such amount up to the Principal amount of this bond which will allow the municipality to complete the improvements.

Signed, sealed, and dated, this <u>31st</u> Da	y of <u>_July , 1998_</u> .	and the second s
Brehob Properties, LLC. Principal	Intercargo Insurance Com	OINSURANCE
BY:	BY: Aus Bardo	SEAL SEAL
	Rus Brodhead Attorney	Pact #166
		Annonemental and the second second

09/2 No Power of	9/1998 Attomay on this form shall	1450 East Ame M Schaumbur	NSURANCE COMPA arican Lans • 20th Floor rg, Illinois 60173-6488 00-394-3924	NY
rocognizance	bonda, undartakings, s ar other written obligations thereof executed on or after on date.		ia I T TO MININ WAL	POWER # L.F01-08625
PRINCIPAL	Brehob Properties 4316 Bluff Road,,	LLC Indianapolis,IN 46217		
OBLIGEE	Hamilton County One Hamilton Sea	Board of Commissioners tare, Noblesville, Indiana	· · · · · · · · · · · · · · · · · · ·	
DESCRIPTION	& LOCATION OF OBLIGATION	Band Location (Nobleaville,	IN	
PENAL SUM	\$5,000.00	PRINCIPAL TAX JD.	PROJECT #	

LIMITED POWER OF ATTORNEY

To be used only in conjunction with the bond specified herein.

This Power of Attorney may not be used in conjunction with any other Power of Attorney. This Power of Attorney is void if altered or erased. This Power of Attorney bears the numbered seal of INTERCARGO INSURANCE COMPANY. No representations or warranties regarding this Power of Attorney may be made by any person other than an authorized officer of INTERCARGO INSURANCE COMPANY, and must be in writing. Questions or inquiries regarding this Power of Attorney must be addressed to INTERCARGO INSURANCE COMPANY, Attention: Contract Bond Underwriting Department. This Power of Attorney shall be governed by the laws of the State of Illinois.

KNOW ALL MEN BY THESE PRESENTS: That INTERCARGO INSURANCE COMPANY, a corporation organized and existing by virtue of the laws of the State of Rinois does hereby nominate, constitute and appoint:

Rus Brodhead

its true and lawful Attorney-in-fact to make, execute, attest, scal and deliver for and on its behalf, as surety, and as its act and deed, where required, any and all bonds, undertakings, recognizances and written obligations in the nature thereof, as follows:

Bid Bonds up to \$600,000 License & Permit and Miscellaneous bonds up to \$500,000 Performance & Payment Bonds up to \$3,000,000.00 Court Bonds up to \$500,000.00

Such bonds and undertakings, when duly executed by the aforesaid Attorney-in-fact shall be binding upon the said Company as fully and to the same extent as if such bonds and undertakings were signed by the President and Secretary of the Company and sealed with its corporate seal. This appointment is made under and by authority of the By-Laws of the Company, which are now in full force and effect.

STATE OF ILLINOIS 33. COUNTY OF COOK

I, Michael L. Rybak Secretary of the INTERCARGO INSURANCE COMPANY a corporation of the State of Illinois, do hereby certify that the above and foregoing is a full, true and correct copy of Power of Attorney issued by said Company, and that I have compared same with the approximation of that it is a correct transcript therefrom and of the whole of the original and that the said Power of Attorney issued by the original and that the said Power of Attorney issued by the original and that the said Power of Attorney issued by the original and that the said Power of Attorney issued by the original and that the said Power of Attorney issued by the original and that the said Power of Attorney issued by the original and that the said Power of Attorney issued by the original and that the said Power of Attorney issued by the original and that the said Power of Attorney issued by the original and that the said Power of Attorney issued by the original and that the said Power of Attorney issued by the original and that the said Power of Attorney issued by the original and that the said Power of Attorney issued by the original and that the said Power of Attorney issued by the original and that the said Power of Attorney issued by the original and that the said Power of Attorney issued by the original atto

IN WITHESS WPICHEDF. I dave he Schauffehunge Hiliporis dis	neonto set my hand a	and affixed the seal of said Com	pany, nt 	
E SEAL Star	Commen B	Prichal	1 L. C.	
The ALINOIS THE AND THE AND THE AND THE AND THE AND THE ADDRESS AND THE ADDRES	SEAL	S)	CRETARY	
This copy, printed from the Digital Archive	of the Hamilton Count	ty Surveyor's Office; One Hamilton	n Co. Square, Ste. 188, Noblesville, In 46060 WIEE 7 8661 18 1101	

RESOLUTIONS OF THE BOARD OF DIRECTORS

This Power of Attorney is granted and is signed by facsimile under and by the authority of the following Resolution adopted by the Board of Directors of the Company on the 5th day of December, 1988:

"RESOLVED. That the President, or any Vice President of the Company or any person designated by any one of them is hereby sutherized to execute Powers of Attorney quelifying the attorney named in the given Power of Attorney to execute in behalf of the Company, bonds, undertakings and all contracts of suretyship, and that any Secretary or any Assistant Secretary of the Company be, and that each or any of them hereby is authorized to attest the execution of any such Power of Attorney, and to attach thereto the Seal of the Company.

FURTHER RESOLVED. That the signature of such officers and the Seal of the Company may be affixed to any such Power of Attorney or to any certificate relating thereto by facsimile, and any such Power of Attorney or certificate bearing such facsimile signatures or facsimile seal shall be thereafter valid and binding upon the Company with respect to any bond, undertaking or contract of suretyship to which it is attached."

Bonds executed upder this Power of Attorney may be executed under facsimile signature and seal pursuant to the following Resolution adopted by the Board of Directors of the Company on April 4, 1987:

"RESOLVED, That the signature of James R. Zuhlke, as President of this Corporation, and the seal of this Corporation may be affixed or printed on any and all bonds, undertakings, recognizances, or other written obligations thereof, on any revocation of any Power of Attorney, or on any certificate relating thereto, by facsimile, and any Power of Attorney, any revocation of any Power of Attorney, bonds, undertakings, recognizances, certificate or other written obligation, bearing such facsimile alguarure or facsimile scal shall be valid and binding upon the Corporation."

IN WITNESS WHEREOF, the INTERCARGO INSURANCE COMPANY has caused its corporate seal to be here unto affixed, and these presents to be signed by its duly authorized officers this 1041 day of September , 1996.

1996 ber Srpor INTERCARGO INSURANCE COMPANY 0 TOINENI SECRETARY STATE OF ILLINOIS COUNTY OF COOK

On this <u>10th</u> day of <u>Semember</u>, 1996 before me personally came <u>James R. Zuhike</u> to me known, who, being duly sworn, did depose and say: that he is President of the Corporation described in and which executed the above instrument; that he knows the scal of said Corporation; that the seal affixed to the aforesaid instrument is such corporate seal and was affixed thereto by order and authority of the Board of Directors of said Company; and that he executed the said instrument by like order and authority.



NOTARY PUBLIC



Sta. 21+87.00 "A" Sta. 21+36,88 "A" TOPERTY Sta. 20+67.22 "A" Sta. 24+25.75 "4"-Sta. 22+46.12 "A" 880 EX.18" CMP INV.878.42 FROM NORTH DREDGING OF DITCH IS TO BEGIN AT STA. 24+26, 876,47 (4' BOTTOM) 879 878 877 EX.8" CMP INV.876.29 FROM SOUTH 76.1 \bigcirc 876 0 875. 875 874 58 EXISTING POST DREDGED 873 STATE 872 24+00 21+00 23+00 22+00 20+00

